

June 24, 2022

Town of Chilmark Conservation Commission P. O. Box 119 Chilmark, MA 02535

Department of Environmental Protection Southeast Region 20 Riverside Drive Lakeville, MA 02347

Re: Lewis #11 Homeward Way, Chilmark Assessor Parcel VLS&E Job No. 260-1

Dear Board Members and D.E.P.,

Enclosed please find a Notice of Intent to trench, install and maintain a proposed sewer line within the buffer zone to a bordering vegetated wetland on the above referenced property.

If you need any additional information or have questions please contact our office.

Sincerely,

Reid G. Silva, PE PLS Professional Engineer Professional Land Surveyor

Plans & Materials List

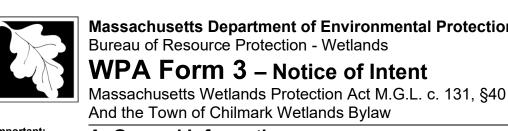
Steven Lewis & Serenella Sferza #11 Homeward Way, Chilmark Assessor Parcel 20-95-1

- a. Notice of Intent Application
- b. Abutter Notification dated June 24, 2022
- c. Abutter Report
- d. Chilmark Assessor Map
- e. USGS Topographic Quadrangle
- f. Septic Tie-In Plan in Chilmark, Mass.

Prepared for Steven Lewis

By Vineyard Land Surveying & Engineering, Inc.

Dated: May 20, 2022 Scale 1 inch = 30 feet



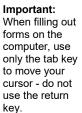
Massachusetts Department of Environmental Protection Bureau of Resource Protection - Wetlands Provided by MassDEP:

WPA Form 3 – Notice of Intent

MassDEP File Number

Document Transaction Number

Chilmark





Note:
Before
completing this
form consult
your local
Conservation
Commission
regarding any
municipal bylaw
or ordinance.

r	nd the Town of Chilmark Wetlands B	J · · · · ·	
	. General Information		
•	Project Location (Note: electronic filers wi	ill click on button to locate pro	oject site):
	11 Homeward Way	Chilmark	02535
	a. Street Address	b. City/Town	c. Zip Code
	Latitude and Longitude:		
		d. Latitude	e. Longitude
	20 5 Annual Mar (Dist Newsborn	95-1	
	f. Assessors Map/Plat Number	g. Parcel /Lot Number	
-	Applicant:		
	Steven Lewis and	Serenella Sferz	a
	a. First Name	b. Last Name	
	c/o Vineyard Land Surveying & Engineerir	ng, Inc.	
	c. Organization		
	P. O. Box 421		
	d. Street Address		
	West Tisbury	MA	02575
	e. City/Town	f. State	g. Zip Code
	508-693-3774	raid@ulaa nat	
	h. Phone Number i. Fax Number	ieid@vlse.net j. Email Address	
5.		j. Email Address	nore than one owner
-	h. Phone Number i. Fax Number	j. Email Address	nore than one owner
	h. Phone Number i. Fax Number	j. Email Address	nore than one owner
-	h. Phone Number i. Fax Number Property owner (required if different from a	j. Email Address applicant):	nore than one owner
-	h. Phone Number i. Fax Number Property owner (required if different from a	j. Email Address applicant):	nore than one owner
-	h. Phone Number Property owner (required if different from a a. First Name	j. Email Address applicant):	nore than one owner
5.	h. Phone Number i. Fax Number Property owner (required if different from a a. First Name c. Organization d. Street Address	j. Email Address applicant): b. Last Name	
-	h. Phone Number Property owner (required if different from a a. First Name c. Organization	j. Email Address applicant):	nore than one owner
\$_	h. Phone Number i. Fax Number Property owner (required if different from a a. First Name c. Organization d. Street Address	j. Email Address applicant): b. Last Name	
	h. Phone Number i. Fax Number Property owner (required if different from a a. First Name c. Organization d. Street Address e. City/Town	j. Email Address applicant): b. Last Name f. State	
	h. Phone Number i. Fax Number Property owner (required if different from a a. First Name c. Organization d. Street Address e. City/Town h. Phone Number i. Fax Number Representative (if any): Reid G.	j. Email Address applicant): Check if r b. Last Name	
	h. Phone Number i. Fax Number Property owner (required if different from a a. First Name c. Organization d. Street Address e. City/Town h. Phone Number i. Fax Number Representative (if any): Reid G. a. First Name	j. Email Address applicant):	
	h. Phone Number i. Fax Number Property owner (required if different from a a. First Name c. Organization d. Street Address e. City/Town h. Phone Number i. Fax Number Representative (if any): Reid G. a. First Name Vineyard Land Surveying & Engineering,	j. Email Address applicant):	
	h. Phone Number i. Fax Number Property owner (required if different from a a. First Name c. Organization d. Street Address e. City/Town h. Phone Number i. Fax Number Representative (if any): Reid G. a. First Name Vineyard Land Surveying & Engineering, I c. Company	j. Email Address applicant):	
	h. Phone Number i. Fax Number Property owner (required if different from a a. First Name c. Organization d. Street Address e. City/Town h. Phone Number i. Fax Number Representative (if any): Reid G. a. First Name Vineyard Land Surveying & Engineering, I c. Company P. O. Box 421	j. Email Address applicant):	
	h. Phone Number i. Fax Number Property owner (required if different from a a. First Name c. Organization d. Street Address e. City/Town h. Phone Number i. Fax Number Representative (if any): Reid G. a. First Name Vineyard Land Surveying & Engineering, I c. Company P. O. Box 421 d. Street Address	j. Email Address applicant):	g. Zip Code
	h. Phone Number i. Fax Number Property owner (required if different from a a. First Name c. Organization d. Street Address e. City/Town h. Phone Number i. Fax Number Representative (if any): Reid G. a. First Name Vineyard Land Surveying & Engineering, I c. Company P. O. Box 421 d. Street Address	j. Email Address applicant): Check if r b. Last Name f. State j. Email address Silva, PE/PLS b. Last Name Inc.	g. Zip Code
3. 1.	h. Phone Number i. Fax Number Property owner (required if different from a a. First Name c. Organization d. Street Address e. City/Town h. Phone Number i. Fax Number Representative (if any): Reid G. a. First Name Vineyard Land Surveying & Engineering, I c. Company P. O. Box 421 d. Street Address West Tisbury e. City/Town	j. Email Address applicant): Check if r b. Last Name f. State j. Email address j. Email address Silva, PE/PLS b. Last Name Inc.	g. Zip Code
	h. Phone Number i. Fax Number Property owner (required if different from a a. First Name c. Organization d. Street Address e. City/Town h. Phone Number i. Fax Number Representative (if any): Reid G. a. First Name Vineyard Land Surveying & Engineering, I c. Company P. O. Box 421 d. Street Address	j. Email Address applicant): Check if r b. Last Name f. State j. Email address Silva, PE/PLS b. Last Name Inc.	g. Zip Code

5. Total WPA Fee Paid (from NOI Wetland Fee Transmittal Form):

\$110.00	\$42.50	\$67.50
a. Total Fee Paid	b. State Fee Paid	c. City/Town Fee Paid

4

wpaform3.doc • rev. 6/18/2020

Massachusetts Department of Environmental Protection Provided by MassDEP:

Bureau of Resource Protection - Wetlands

WPA Form 3 – Notice of Intent

Massachusetts Wetlands Protection Act M.G.L. c. 131, §40 And the Town of Chilmark Wetlands Bylaw

A. General Information (continued)

6. General Project Description:

Trench, install and maintain a proposed sewer line.

7a. Project Type Checklist: (Limited Project Types see Section A. 7b.)

1.	Single Family Home	2. Residential Subdivision
3.	Commercial/Industrial	4. Dock/Pier
5.		6. 🗌 Coastal engineering Structure
7.	Agriculture (e.g., cranberries, forestry)	8. 🔲 Transportation

- 9. 🗌 Other
- 7b. Is any portion of the proposed activity eligible to be treated as a limited project (including Ecological Restoration Limited Project) subject to 310 CMR 10.24 (coastal) or 310 CMR 10.53 (inland)?

1. 🗌 Yes	If yes, describe which limited project applies to this project. (See 310 CMR
1. 🔄 163	10.24 and 10.53 for a complete list and description of limited project types)

2. Limited Project Type

If the proposed activity is eligible to be treated as an Ecological Restoration Limited Project (310 CMR10.24(8), 310 CMR 10.53(4)), complete and attach Appendix A: Ecological Restoration Limited Project Checklist and Signed Certification.

8. Property recorded at the Registry of Deeds for:

Dukes	Cert. 14720 Doc. 87354
a. County	b. Certificate # (if registered land)
LC 80	183
c. Book	d. Page Number

B. Buffer Zone & Resource Area Impacts (temporary & permanent)

- 1. Buffer Zone Only Check if the project is located only in the Buffer Zone of a Bordering Vegetated Wetland, Inland Bank, or Coastal Resource Area.
- 2. Inland Resource Areas (see 310 CMR 10.54-10.58; if not applicable, go to Section B.3, Coastal Resource Areas).

Check all that apply below. Attach narrative and any supporting documentation describing how the project will meet all performance standards for each of the resource areas altered, including standards requiring consideration of alternative project design or location.

MassDEP File Number

Document Transaction Number Chilmark City/Town



Massachusetts Department of Environmental Protection Bureau of Resource Protection - Wetlands Provided by MassDEP:

WPA Form 3 – Notice of Intent

Massachusetts Wetlands Protection Act M.G.L. c. 131, §40 And the Town of Chilmark Wetlands Bylaw

MassDEP File Number

Document Transaction Number Chilmark City/Town

B. Buffer Zone & Resource Area Impacts (temporary & permanent) (cont'd)

	<u>Resour</u>	<u>ce Area</u>	Size of Proposed Alteration	Proposed Replacement (if any)			
For all projects	a. 🗌 b. 🗍	Bank Bordering Vegetated	1. linear feet	2. linear feet			
affecting other Resource Areas, please attach a	D	Wetland	1. square feet	2. square feet			
narrative explaining how the resource	c. 🗌	Land Under Waterbodies and	1. square feet	2. square feet			
area was delineated.		Waterways	3. cubic yards dredged				
	<u>Resour</u>	<u>ce Area</u>	Size of Proposed Alteration	Proposed Replacement (if any)			
	d. 🗌	Bordering Land Subject to Flooding	1. square feet	2. square feet			
	e. 🗌	Isolated Land	3. cubic feet of flood storage lost	4. cubic feet replaced			
	0.	Subject to Flooding	1. square feet				
			2. cubic feet of flood storage lost	3. cubic feet replaced			
	f. 🗌	Riverfront Area	1. Name of Waterway (if available) - spe	cify coastal or inland			
	2.	Width of Riverfront Area	(check one):				
	25 ft Designated Densely Developed Areas only						
		100 ft New agricult	ural projects only				
		200 ft All other proj					
	3.	Total area of Riverfront Are	ea on the site of the proposed projec	square feet			
	4.	Proposed alteration of the I	Riverfront Area:				
	a.1	total square feet	b. square feet within 100 ft.	c. square feet between 100 ft. and 200 ft.			
	5.	Has an alternatives analysi	is been done and is it attached to th	is NOI? Yes No			
	6.	Was the lot where the activ	vity is proposed created prior to Aug	ust 1, 1996? 🗌 Yes 🗌 No			
3	. 🗌 Coa	astal Resource Areas: (See	e 310 CMR 10.25-10.35)				
	Note:	for coastal riverfront areas.	, please complete Section B.2.f. ab	ove.			



Massachusetts Wetlands Protection Act M.G.L. c. 131, §40

Bureau of Resource Protection - Wetlands

And the Town of Chilmark Wetlands Bylaw

WPA Form 3 – Notice of Intent

MassDEP File Number

Document Transaction Number Chilmark

City/Town

B. Buffer Zone & Resource Area Impacts (temporary & permanent) (cont'd)

Check all that apply below. Attach narrative and supporting documentation describing how the project will meet all performance standards for each of the resource areas altered, including standards requiring consideration of alternative project design or location.

Online Users: Include your document	<u>F</u>	Resour	ce Area	Size of Proposed Alteration	Proposed Replacement (if any)
transaction number	а	a. 🗌	Designated Port Areas	Indicate size under Land Under	the Ocean, below
(provided on your receipt page) with all supplementary	b	o. 🗌	Land Under the Ocean	1. square feet	
information you submit to the				2. cubic yards dredged	
Department.	C	s. 🗌	Barrier Beach	Indicate size under Coastal Beac	hes and/or Coastal Dunes below
	d	I. 🗌	Coastal Beaches	1. square feet	2. cubic yards beach nourishment
	e	e. 🗌	Coastal Dunes	1. square feet	2. cubic yards dune nourishment
				Size of Proposed Alteration	Proposed Replacement (if any)
	f.		Coastal Banks	1. linear feet	
	g	g. 🗌	Rocky Intertidal Shores	1. square feet	
	h	n. 🗌	Salt Marshes	1. square feet	2. sq ft restoration, rehab., creation
	i.		Land Under Salt Ponds	1. square feet	
				2. cubic yards dredged	
	j.		Land Containing Shellfish	1. square feet	
	k	K. 🗌	Fish Runs	Indicate size under Coastal Bank Ocean, and/or inland Land Under above	
				1. cubic yards dredged	
	I.		Land Subject to	1 aquara fact	
	4. 🗌	Coastal Storm Flowage 1. square feet Restoration/Enhancement			
	l' s	f the pr	oject is for the purpose of r footage that has been ente	estoring or enhancing a wetland re red in Section B.2.b or B.3.h above	
	a	a. square	feet of BVW	b. square feet of Sa	alt Marsh
	5. [Pro	ject Involves Stream Cross	ings	

b. number of replacement stream crossings



Bureau of Resource Protection - Wetlands

WPA Form 3 – Notice of Intent

Massachusetts Wetlands Protection Act M.G.L. c. 131, §40 And the Town of Chilmark Wetlands Bylaw MassDEP File Number

Document Transaction Number Chilmark City/Town

C. Other Applicable Standards and Requirements

This is a proposal for an Ecological Restoration Limited Project. Skip Section C and complete Appendix A: Ecological Restoration Limited Project Checklists – Required Actions (310 CMR 10.11).

Streamlined Massachusetts Endangered Species Act/Wetlands Protection Act Review

 Is any portion of the proposed project located in Estimated Habitat of Rare Wildlife as indicated on the most recent Estimated Habitat Map of State-Listed Rare Wetland Wildlife published by the Natural Heritage and Endangered Species Program (NHESP)? To view habitat maps, see the Massachusetts Natural Heritage Atlas or go to http://maps.massgis.state.ma.us/PRI_EST_HAB/viewer.htm.

a. 🗌 Yes 🛛 No	If yes, include proof of mailing or hand delivery of NOI to:
	Natural Heritage and Endangered Species Program Division of Fisheries and Wildlife
August 1, 2021	1 Rabbit Hill Road
b. Date of map	Westborough, MA 01581

If yes, the project is also subject to Massachusetts Endangered Species Act (MESA) review (321 CMR 10.18). To qualify for a streamlined, 30-day, MESA/Wetlands Protection Act review, please complete Section C.1.c, and include requested materials with this Notice of Intent (NOI); *OR* complete Section C.2.f, if applicable. *If MESA supplemental information is not included with the NOI, by completing Section 1 of this form, the NHESP will require a separate MESA filing which may take up to 90 days to review (unless noted exceptions in Section 2 apply, see below).*

c. Submit Supplemental Information for Endangered Species Review*

1. Dercentage/acreage of property to be altered:

(a) within wetland Resource Area

percentage/acreage

(b) outside Resource Area

percentage/acreage

- 2. Assessor's Map or right-of-way plan of site
- 2. Project plans for entire project site, including wetland resource areas and areas outside of wetlands jurisdiction, showing existing and proposed conditions, existing and proposed tree/vegetation clearing line, and clearly demarcated limits of work **
 - (a) Project description (including description of impacts outside of wetland resource area & buffer zone)
 - (b) Photographs representative of the site

^{*} Some projects **not** in Estimated Habitat may be located in Priority Habitat, and require NHESP review (see <u>https://www.mass.gov/ma-</u> endangered-species-act-mesa-regulatory-review).

Priority Habitat includes habitat for state-listed plants and strictly upland species not protected by the Wetlands Protection Act.

^{**} MESA projects may not be segmented (321 CMR 10.16). The applicant must disclose full development plans even if such plans are not required as part of the Notice of Intent process.



Bureau of Resource Protection - Wetlands

WPA Form 3 – Notice of Intent

MassDEP File Number

Document Transaction Number Chilmark City/Town

Massachusetts Wetlands Protection Act M.G.L. c. 131, §40 And the Town of Chilmark Wetlands Bylaw

C. Other Applicable Standards and Requirements (cont'd)

(c) MESA filing fee (fee information available at <u>https://www.mass.gov/how-to/how-to-file-for-a-mesa-project-review</u>).

Make check payable to "Commonwealth of Massachusetts - NHESP" and *mail to NHESP* at above address

Projects altering 10 or more acres of land, also submit:

- (d) Vegetation cover type map of site
- (e) Project plans showing Priority & Estimated Habitat boundaries
- (f) OR Check One of the Following
- 1. Project is exempt from MESA review. Attach applicant letter indicating which MESA exemption applies. (See 321 CMR 10.14, <u>https://www.mass.gov/service-details/exemptions-from-review-for-projectsactivities-in-priority-habitat</u>; the NOI must still be sent to NHESP if the project is within estimated habitat pursuant to 310 CMR 10.37 and 10.59.)

2. 🗌	Separate MESA review ongoing.		
2.		a. NHESP Tracking #	 b. Date submitted to NHESP

- 3. Separate MESA review completed. Include copy of NHESP "no Take" determination or valid Conservation & Management Permit with approved plan.
- 3. For coastal projects only, is any portion of the proposed project located below the mean high water line or in a fish run?

a. 🛛 Not applicable – project is in inland resource area only	b. 🗌 Yes	🗌 No
---	----------	------

If yes, include proof of mailing, hand delivery, or electronic delivery of NOI to either:

South Shore - Cohasset to Rhode Island border, and North Shore - Hull to New Hampshire border: the Cape & Islands:

Division of Marine Fisheries -Southeast Marine Fisheries Station Attn: Environmental Reviewer 836 South Rodney French Blvd. New Bedford, MA 02744 Email: <u>dmf.envreview-south@mass.gov</u> Division of Marine Fisheries -North Shore Office Attn: Environmental Reviewer 30 Emerson Avenue Gloucester, MA 01930 Email: <u>dmf.envreview-north@mass.gov</u>

Also if yes, the project may require a Chapter 91 license. For coastal towns in the Northeast Region, please contact MassDEP's Boston Office. For coastal towns in the Southeast Region, please contact MassDEP's Southeast Regional Office.

c. Is this an aquaculture project?

Ь	Yes	No
u.	165	INU

If yes, include a copy of the Division of Marine Fisheries Certification Letter (M.G.L. c. 130, § 57).

		assachusetts Department of Environmental Protection Provided by MassDEP:			
		Ireau of Resource Protection - Wetlands MassDEP File Number			
		/PA Form 3 – Notice of Intent	-		
		assachusetts Wetlands Protection Act M.G.L. c. 131, §40			
	An	id the Town of Chilmark Wetlands Bylaw	_		
	C.	Other Applicable Standards and Requirements (cont'd)			
	4.	Is any portion of the proposed project within an Area of Critical Environmental Concern (ACEC)?			
Online Users: Include your document		a. Yes No If yes, provide name of ACEC (see instructions to WPA Form 3 or MassDEP Website for ACEC locations). Note: electronic filers click on Website.			
transaction number		b. ACEC	-		
(provided on your receipt page)	5.	Is any portion of the proposed project within an area designated as an Outstanding Resource Water (ORW) as designated in the Massachusetts Surface Water Quality Standards, 314 CMR 4.00?			
with all supplementary		a. 🗌 Yes 🖾 No			
information you submit to the Department.	 Is any portion of the site subject to a Wetlands Restriction Order under the Inland Wetlands Restriction Act (M.G.L. c. 131, § 40A) or the Coastal Wetlands Restriction Act (M.G.L. c. 130, § 2 				
		a. 🗌 Yes 🖾 No			
	7.	Is this project subject to provisions of the MassDEP Stormwater Management Standards?			
		 a. Yes. Attach a copy of the Stormwater Report as required by the Stormwater Management Standards per 310 CMR 10.05(6)(k)-(q) and check if: 1. Applying for Low Impact Development (LID) site design credits (as described in Stormwater Management Handbook Vol. 2, Chapter 3) 			
		2. A portion of the site constitutes redevelopment			
		3. Proprietary BMPs are included in the Stormwater Management System.			
		b. No. Check why the project is exempt:			
		1. Single-family house			
		2. Emergency road repair			
		3. Small Residential Subdivision (less than or equal to 4 single-family houses or less than or equal to 4 units in multi-family housing project) with no discharge to Critical Areas.			
	D.	Additional Information	-		
		This is a proposal for an Ecological Restoration Limited Project. Skip Section D and complete Appendix A: Ecological Restoration Notice of Intent – Minimum Required Documents (310 CMR 10.12).			
		Applicants must include the following with this Notice of Intent (NOI). See instructions for details.			
		Online Users: Attach the document transaction number (provided on your receipt page) for any of the following information you submit to the Department.			

- 1. USGS or other map of the area (along with a narrative description, if necessary) containing sufficient information for the Conservation Commission and the Department to locate the site. (Electronic filers may omit this item.)
- 2. Plans identifying the location of proposed activities (including activities proposed to serve as a Bordering Vegetated Wetland [BVW] replication area or other mitigating measure) relative to the boundaries of each affected resource area.



Provided by MassDEP: Massachusetts Department of Environmental Protection

Bureau of Resource Protection - Wetlands

WPA Form 3 – Notice of Intent

MassDEP File Number

Document Transaction Number Chilmark City/Town

Massachusetts Wetlands Protection Act M.G.L. c. 131, §40 And the Town of Chilmark Wetlands Bylaw

D. Additional Information (cont'd)

- 3. Identify the method for BVW and other resource area boundary delineations (MassDEP BVW Field Data Form(s), Determination of Applicability, Order of Resource Area Delineation, etc.), and attach documentation of the methodology.
- 4. 🖂 List the titles and dates for all plans and other materials submitted with this NOI.

a. Plan Title		
Vineyard Land Surveying & Engineering,	Reid G. Silva	
Inc.	c. Signed and Stamped by	
May 20, 2022	1"=30'	
d. Final Revision Date	e. Scale	

f. Additional Plan or Document Title

g. Date

- 5. 🗌 If there is more than one property owner, please attach a list of these property owners not listed on this form.
- 6. Attach proof of mailing for Natural Heritage and Endangered Species Program, if needed.
- 7. 🗌 Attach proof of mailing for Massachusetts Division of Marine Fisheries, if needed.
- 8. 🖂 Attach NOI Wetland Fee Transmittal Form
- 9. Attach Stormwater Report, if needed.

E. Fees

1. Fee Exempt: No filing fee shall be assessed for projects of any city, town, county, or district of the Commonwealth, federally recognized Indian tribe housing authority, municipal housing authority, or the Massachusetts Bay Transportation Authority.

Applicants must submit the following information (in addition to pages 1 and 2 of the NOI Wetland Fee Transmittal Form) to confirm fee payment:

1630	6/24/2022
2. Municipal Check Number	3. Check date
1629	6/24/2022
4. State Check Number	5. Check date
Vineyard Land Surveying & Engineering, Inc.	
6. Payor name on check: First Name	7. Payor name on check: Last Name



Bureau of Resource Protection - Wetlands

WPA Form 3 – Notice of Intent

Massachusetts Wetlands Protection Act M.G.L. c. 131, §40 And the Town of Chilmark Wetlands Bylaw

MassDEP File Number				
Document Transaction Number				
Ob ilus aula				
Chilmark				
City/Town				

F. Signatures and Submittal Requirements

I hereby certify under the penalties of perjury that the foregoing Notice of Intent and accompanying plans, documents, and supporting data are true and complete to the best of my knowledge. I understand that the Conservation Commission will place notification of this Notice in a local newspaper at the expense of the applicant in accordance with the wetlands regulations, 310 CMR 10.05(5)(a).

I further certify under penalties of perjury that all abutters were notified of this application, pursuant to the requirements of M.G.L. c. 131, § 40. Notice must be made by Certificate of Mailing or in writing by hand delivery or certified mail (return receipt requested) to all abutters within 100 feet of the property line of the project location.

1. Signature of Applicant		2. Date
3. Signature of Property Owner (if different)	Rive Lite (Agent)	4. Date June 26, 2022
5. Signature of Representative (if any)		6. Date

For Conservation Commission:

Two copies of the completed Notice of Intent (Form 3), including supporting plans and documents, two copies of the NOI Wetland Fee Transmittal Form, and the city/town fee payment, to the Conservation Commission by certified mail or hand delivery.

For MassDEP:

One copy of the completed Notice of Intent (Form 3), including supporting plans and documents, one copy of the NOI Wetland Fee Transmittal Form, and a **copy** of the state fee payment to the MassDEP Regional Office (see Instructions) by certified mail or hand delivery.

Other:

If the applicant has checked the "yes" box in any part of Section C, Item 3, above, refer to that section and the Instructions for additional submittal requirements.

The original and copies must be sent simultaneously. Failure by the applicant to send copies in a timely manner may result in dismissal of the Notice of Intent.



Massachusetts Department of Environmental Protection Bureau of Resource Protection - Wetlands NOI Wetland Fee Transmittal Form

Massachusetts Wetlands Protection Act M.G.L. c. 131, §40

Important: When filling out forms on the computer, use only the tab key to move your cursor - do not use the return key.

1.

2.

3.



A. Applicant Information

Location of Project:				
11 Homeward Way a. Street Address		Chilmark		
		b. City/Town		
1629		\$42.50		
c. Check number		d. Fee amount		
Applicant Mailing Ac	ddress:			
Steven Lewis and		Serenella Sferza		
a. First Name		b. Last Name		
	Surveying & Engineering, Inc.			
c. Organization				
P. O. Box 421				
d. Mailing Address				
West Tisbury		MA	02575	
e. City/Town		f. State	g. Zip Code	
508-693-3774		reid@vlse.net		
h. Phone Number	i. Fax Number	j. Email Address		
Property Owner (if o	different):			
a. First Name		b. Last Name		
a. First Name		D. Last Name		
c. Organization				
d. Mailing Address				
e. City/Town		f. State	g. Zip Code	
h. Phone Number	i. Fax Number	j. Email Address		

To calculate filing fees, refer to the category fee list and examples in the instructions for filling out WPA Form 3 (Notice of Intent).

B. Fees

Fee should be calculated using the following process & worksheet. *Please see Instructions before filling out worksheet.*

Step 1/Type of Activity: Describe each type of activity that will occur in wetland resource area and buffer zone.

Step 2/Number of Activities: Identify the number of each type of activity.

Step 3/Individual Activity Fee: Identify each activity fee from the six project categories listed in the instructions.

Step 4/Subtotal Activity Fee: Multiply the number of activities (identified in Step 2) times the fee per category (identified in Step 3) to reach a subtotal fee amount. Note: If any of these activities are in a Riverfront Area in addition to another Resource Area or the Buffer Zone, the fee per activity should be multiplied by 1.5 and then added to the subtotal amount.

Step 5/Total Project Fee: Determine the total project fee by adding the subtotal amounts from Step 4.

Step 6/Fee Payments: To calculate the state share of the fee, divide the total fee in half and subtract \$12.50. To calculate the city/town share of the fee, divide the total fee in half and add \$12.50.



Massachusetts Department of Environmental Protection Bureau of Resource Protection - Wetlands NOI Wetland Fee Transmittal Form

Massachusetts Wetlands Protection Act M.G.L. c. 131, §40

B. Fees (continued)

Step 1/Type of Activity	Step 2/Number of Activities	Step 3/Individual Activity Fee	Step 4/Subtotal Activity Fee
1a. work on single family lot	<u>1</u>	<u>\$110.00</u>	\$110.00
	 Step 5/Tot	al Project Fee:	\$110.00
	Step 6/F	ee Payments:	
	Total F	Project Fee:	\$110.00 a. Total Fee from Step 5
	State share of fi		\$42.50 b. 1/2 Total Fee less \$ 12.50
	City/Town share	of filling Fee:	\$67.50 c. 1/2 Total Fee plus \$12.50

C. Submittal Requirements

a.) Complete pages 1 and 2 and send with a check or money order for the state share of the fee, payable to the Commonwealth of Massachusetts.

Department of Environmental Protection Box 4062 Boston, MA 02211

b.) **To the Conservation Commission:** Send the Notice of Intent or Abbreviated Notice of Intent; a **copy** of this form; and the city/town fee payment.

To MassDEP Regional Office (see Instructions): Send a copy of the Notice of Intent or Abbreviated Notice of Intent; a **copy** of this form; and a **copy** of the state fee payment. (E-filers of Notices of Intent may submit these electronically.)

VINEYARD L	AND SURVEYING & ENGINEERING INC PO BOX 421 WEST TISBURY , MA 02575 (508) 693-3774	MARTHA'S BANK VINEYARD BANK 53-7292/2113	1630 <u>6/24/2022</u>
PAY TO THE ORDER OF Sixty S	Town of Chilmark even 50/100		\$ 67.50
MEMO 260-1 Le	ewis - NOI Town Fee	Radi	D SIGNATURE
	"OO1630" :211372925:	45249570# v	
VINEYARD L	AND SURVEYING & ENGINEERING INC PO BOX 421 WEST TISBURY , MA 02575 (508) 693-3774	MARTHA'S BANK VINEYARD BANK 53-7292/2113	1629 6/24/2022
PAY TO THE ORDER OF Forty T	Commonwealth of Massachuse wo 50/100	etts - DEP	_ \$ 42.50
MEMO 260-1 Lev	vis - NOI State Fee	Red AUMPORIZED S	
	"OO1629" 12113729251	45 249570#	



June 24, 2022

Dear Abutter:

Massachusetts General Laws Chapter 131 Section 40 requires any person filing a Notice of Intent with a conservation commission give notification to abutters.

As such an abutter please note that a Notice of Intent has been filed with the Chilmark Conservation Commission on behalf of Steven Lewis to trench, install and maintain a proposed sewer line within the buffer zone to a bordering vegetated wetland. The proposed work is located at #11 Homeward Way, Chilmark Assessor Parcel 20-95-1.

Copies of this Notice of Intent are on file with the Chilmark Conservation Commission at the Town Hall. For more information or to examine copies contact the Conservation Commission at the Town Hall (508)-645-2114 or this office.

At least 5 days before the public hearing, a legal notice will be published in a local paper.

Sincerely,

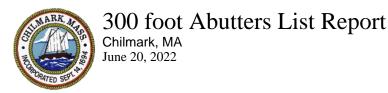
Reid G. Silva, PE/PLS Professional Engineer Professional Land Surveyor



CAI Technologies

6/20/2022

Data shown on this report is provided for planning and informational purposes only. The municipality and CAI Technologies are not responsible for any use for other purposes or misuse or misrepresentation of this report.



Parcel Number: 020-104-00 CAMA Number: 020-104-00 Property Address: 18 HOMEWARD WAY Mailing Address: HOMEWARD WAY LLC

320 EAST 72ND ST. APT# 16B NEW YORK, NY 10021



www.cai-tech.com

6/20/2022

Data shown on this report is provided for planning and informational purposes only. The municipality and CAI Technologies are not responsible for any use for other purposes or misuse or misrepresentation of this report.

