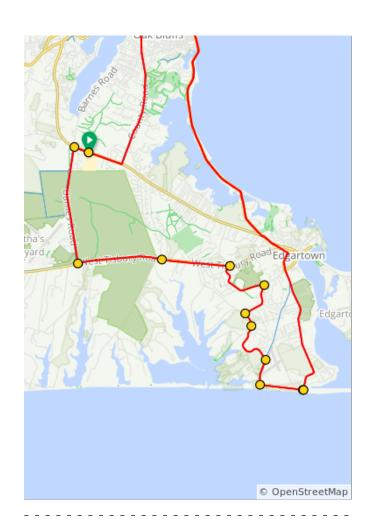
## 25M Ride the Vineyard 2023

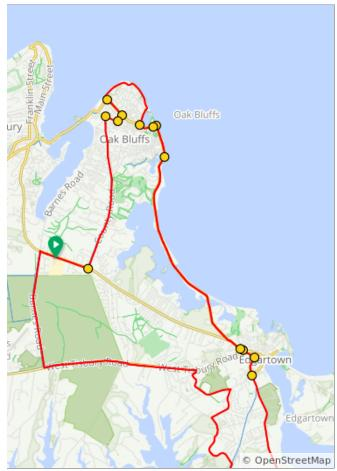
Туре	Dist	Note
•	0.0	Start of route
	0.0	Police Detail- Left onto Edgartown Vineyard Haven Rd
	0.3	At the traffic circle, take the 3rd exit onto Barnes Rd (onto bike path on the right)
	2.7	Left onto bike path at end of Barnes Rd
	4.5	Police Detail-Cross Edgartown-West Tisbury Rd to continue on bike path
	5.9	Right onto Meshacket Rd
	7.1	Right onto Rd to the Plains
	7.9	Police Detail-Turn left onto Meetinghouse Way
	8.2	Continue onto Slough Cove Rd
	9.3	Right onto Herring Creek Rd
	9.8	Left onto Atlantic Dr
	10.7	Rest Stop: South Beach
	10.7	Left onto Katama Rd

10.7 miles. +143/-223 feet

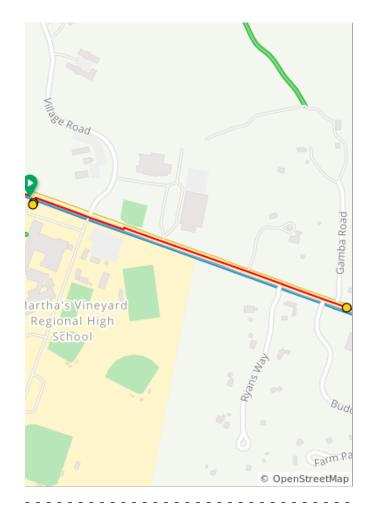
Type	Dist	Note
	13.3	Continue onto Peases Point Way S
	13.7	Police Detail-Turn left onto Cooke St
	14.0	Continue onto bike path on left on Upper Main St
	14.0	Rest Stop: Edgartown Bike Shop
	18.7	Police detail- Cross from where bike path ends on left side of Seaview Ave to right side of road
	19.3	Left onto Oak Bluffs Ave
	19.4	Slight right onto Lake Ave
	19.7	Right onto E Chop Dr
	21.5	Police Detail-Turn left onto New York Ave
	21.9	Right onto Towanticut St
	22.0	Slight right onto Eastville Ave
	22.3	Left onto County Rd
	25.5	Police Detail-Turn right/Cross over Edgartown-Vineyard Haven Rd onto bike path on left side of road

14.8 miles. +340/-305 feet





Туре	Dist	Note
	25.8	Continue onto Edgartown Rd
	26.2	Finish-MVHS
Q	26.2	End of route



0.7 miles. +7/-6 feet